

SCHEDULE "C" EXETER LAND USE PLAN

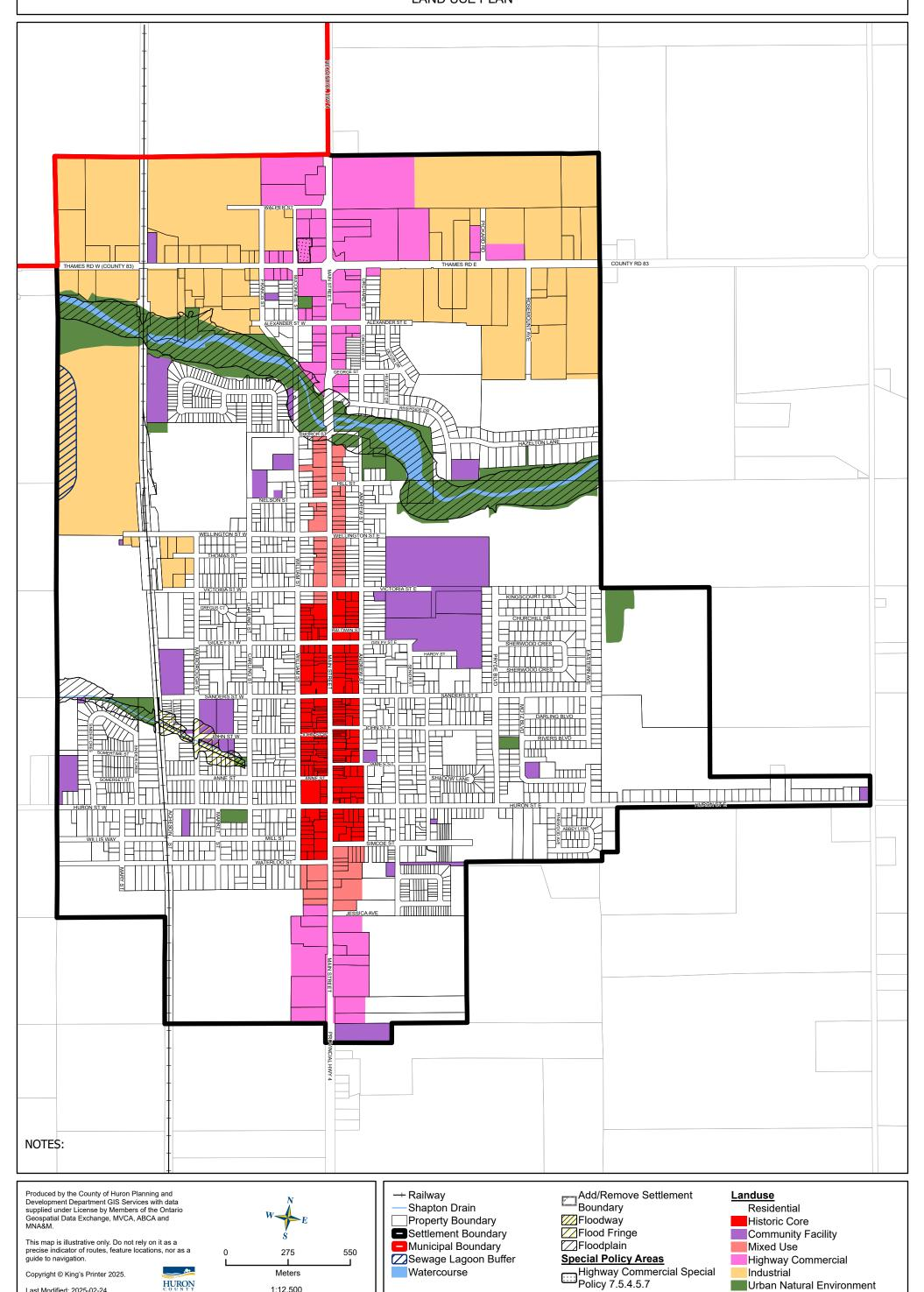
Schedule "C" has been amended by:

OPA 3 Feb 7, 2007 OPA 4 Sep 28, 2007 OPA 5 Feb 28, 2008 OPA 11

OPA 16 Apr 3, 2019 OPA 17 Apr 21, 2019 OPA 20 Oct 19, 2020

Industrial

Urban Natural Environment



Watercourse

Meters

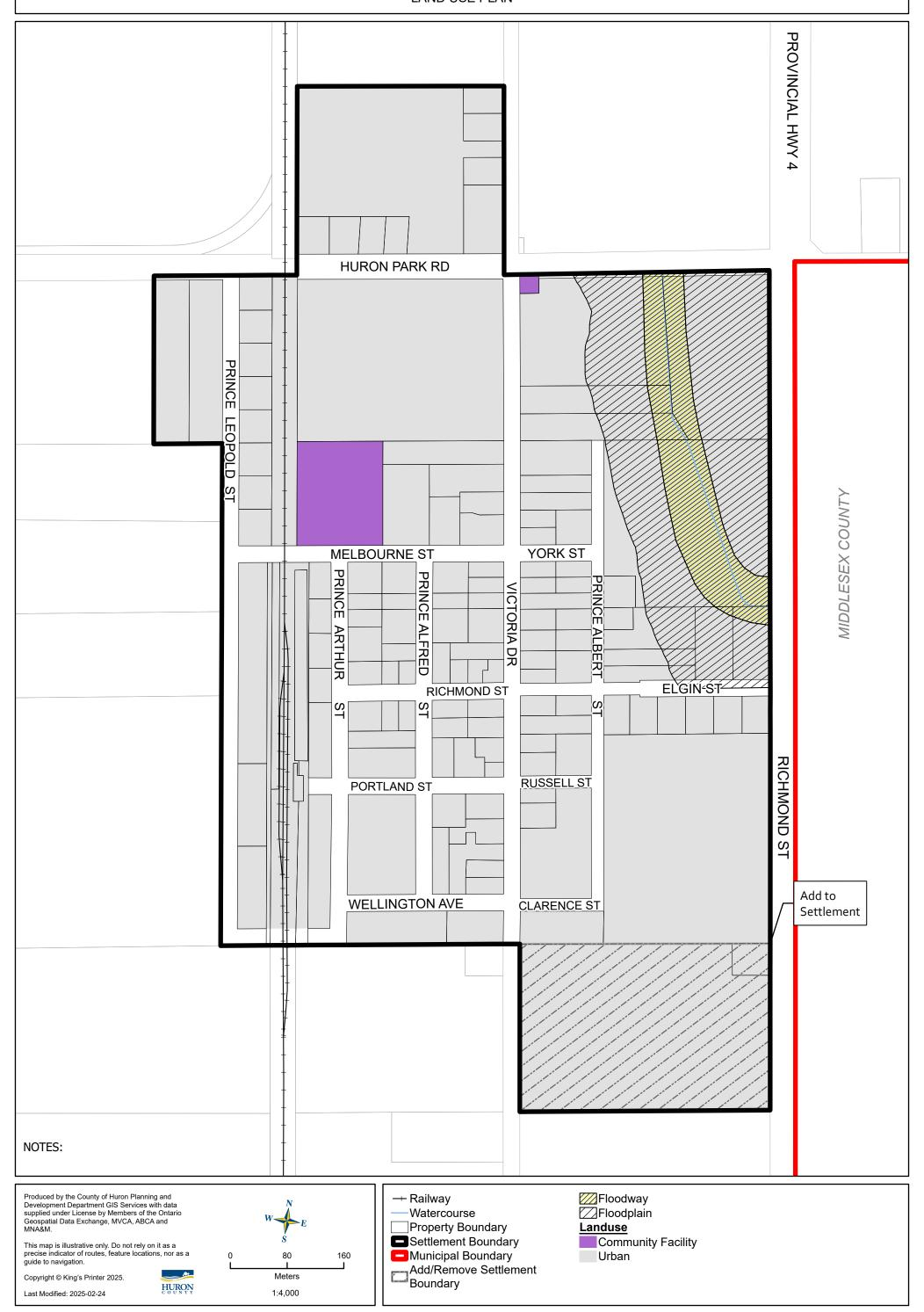
1:12,500

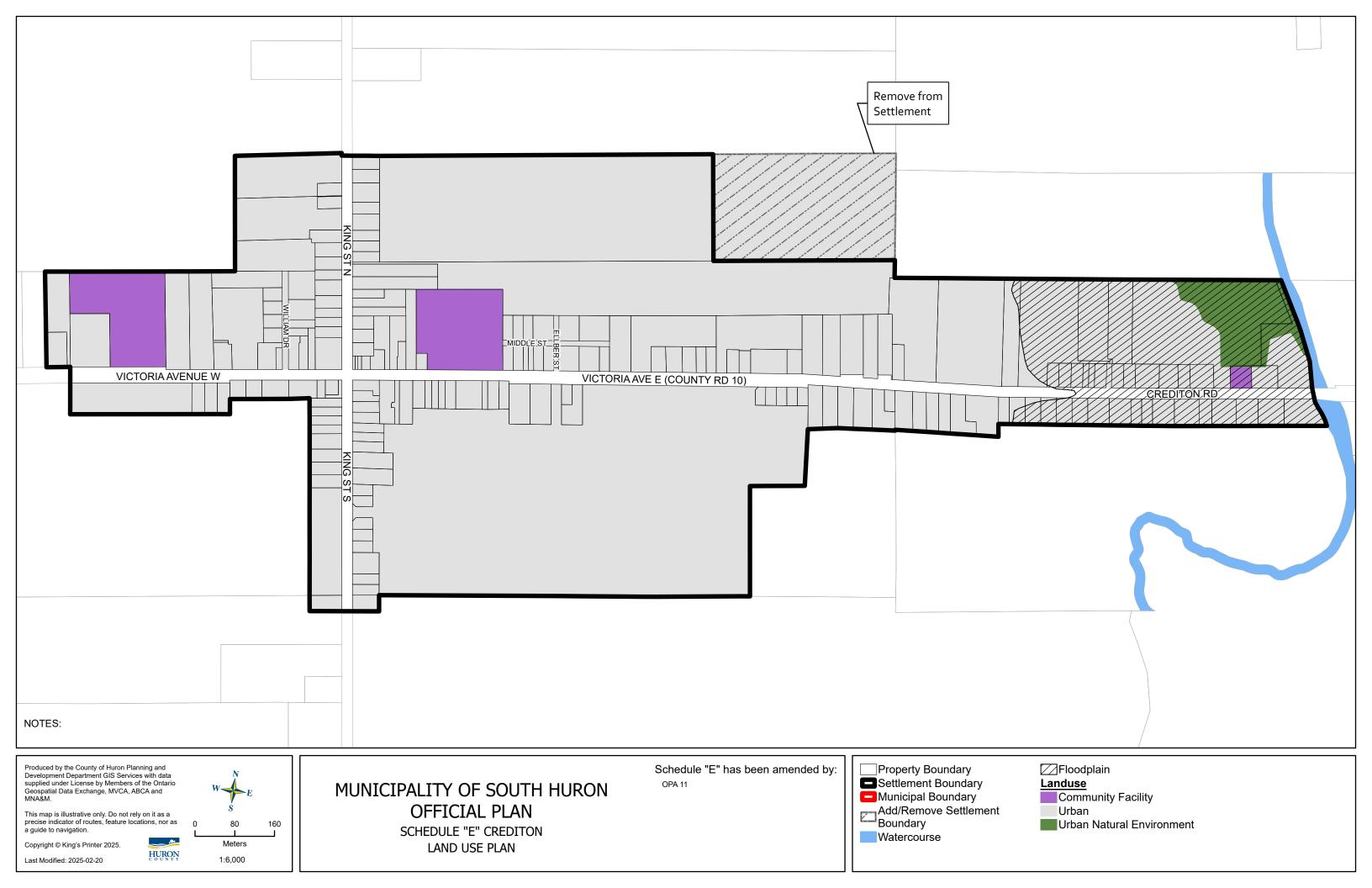
Copyright © King's Printer 2025.

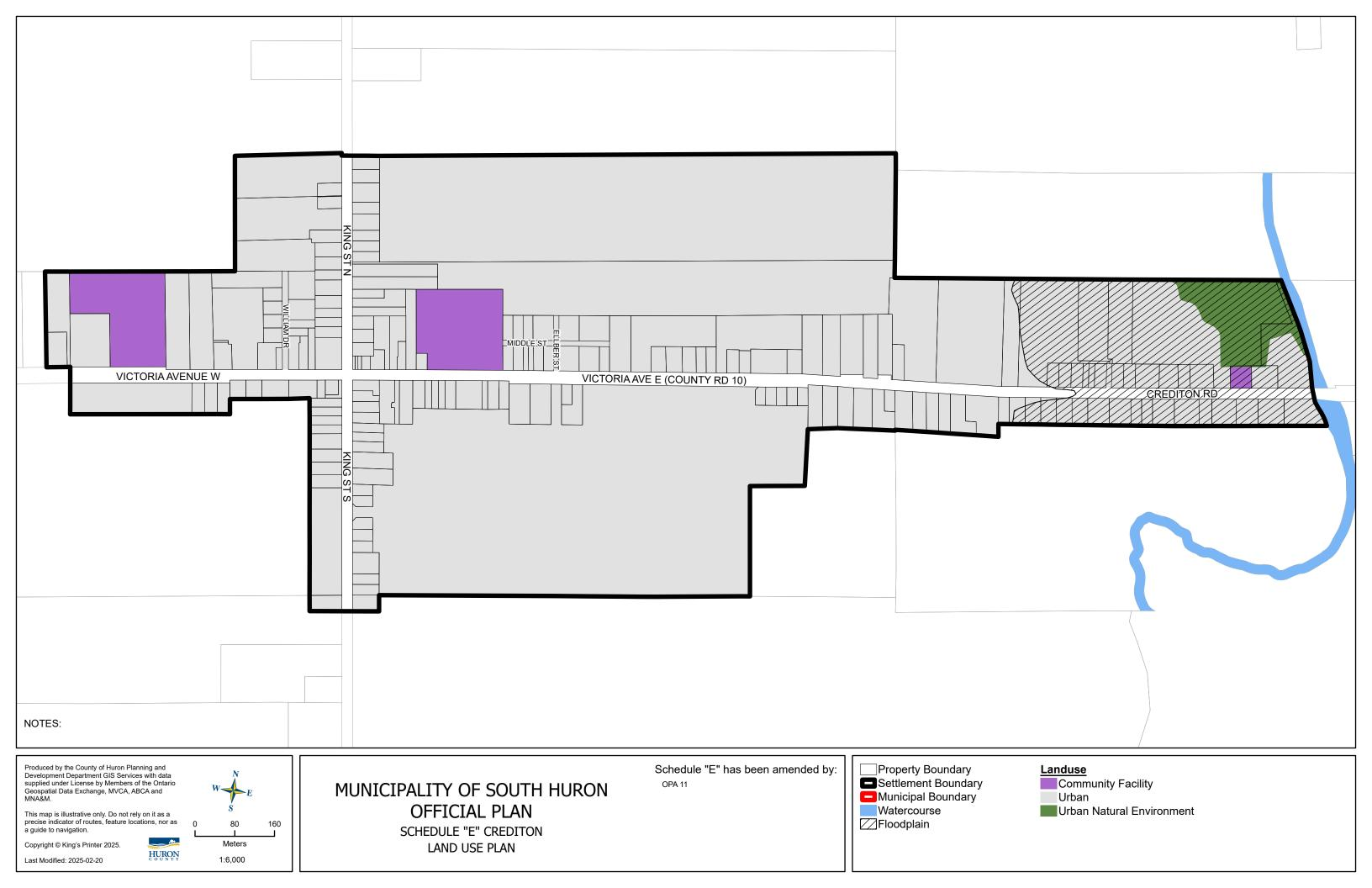
Last Modified: 2025-02-24

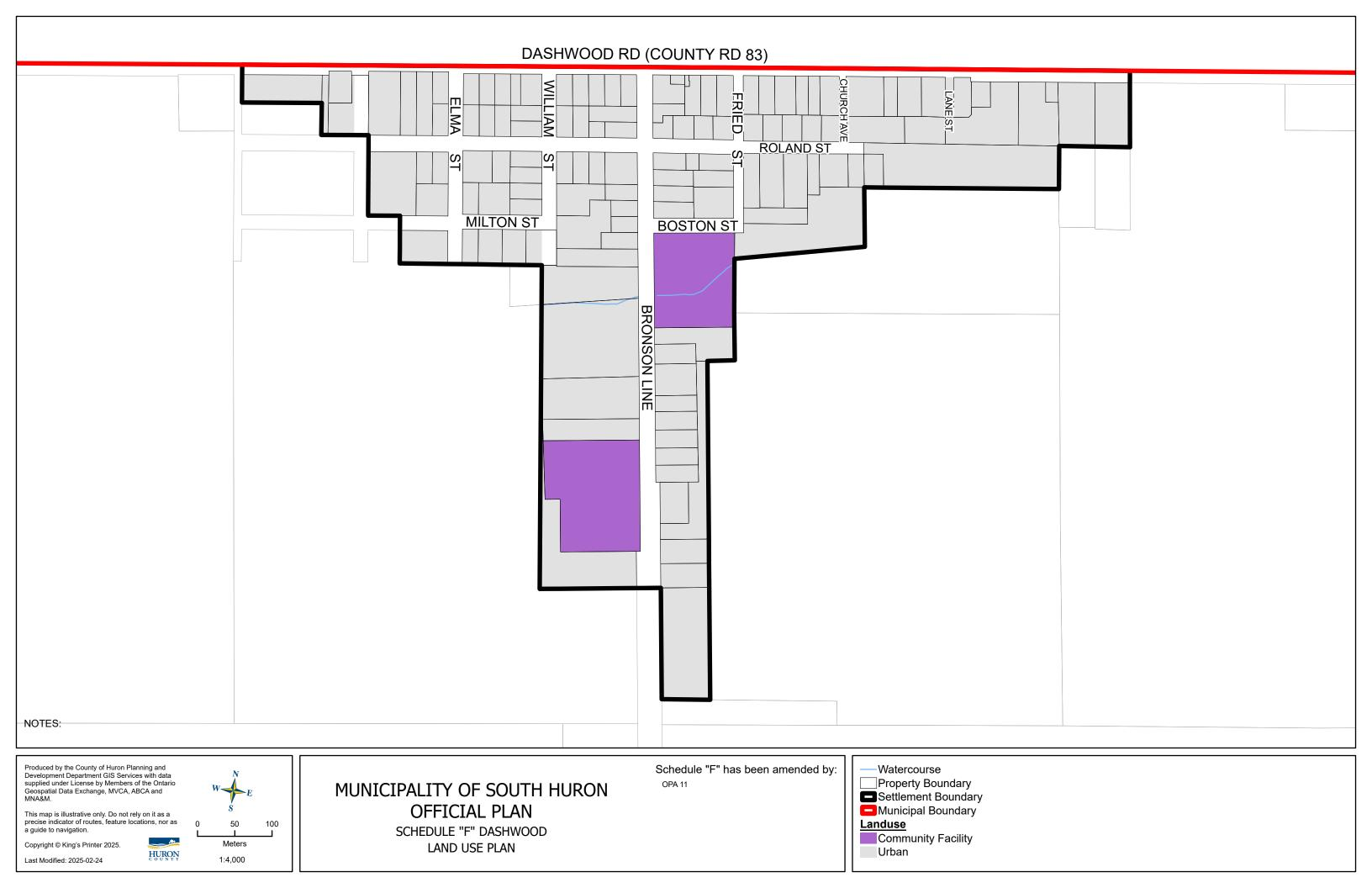
HURON

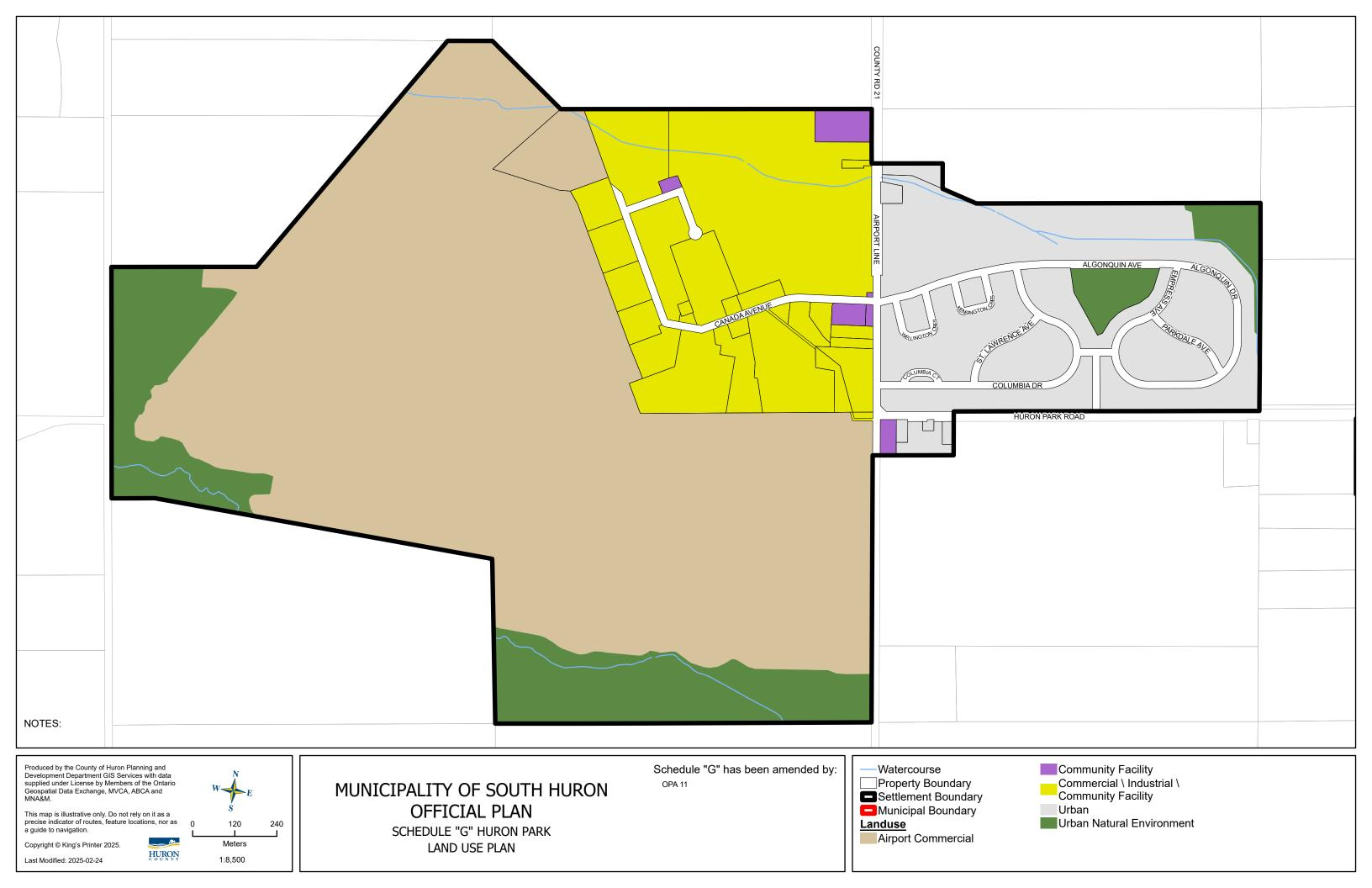
SCHEDULE "D" CENTRALIA LAND USE PLAN









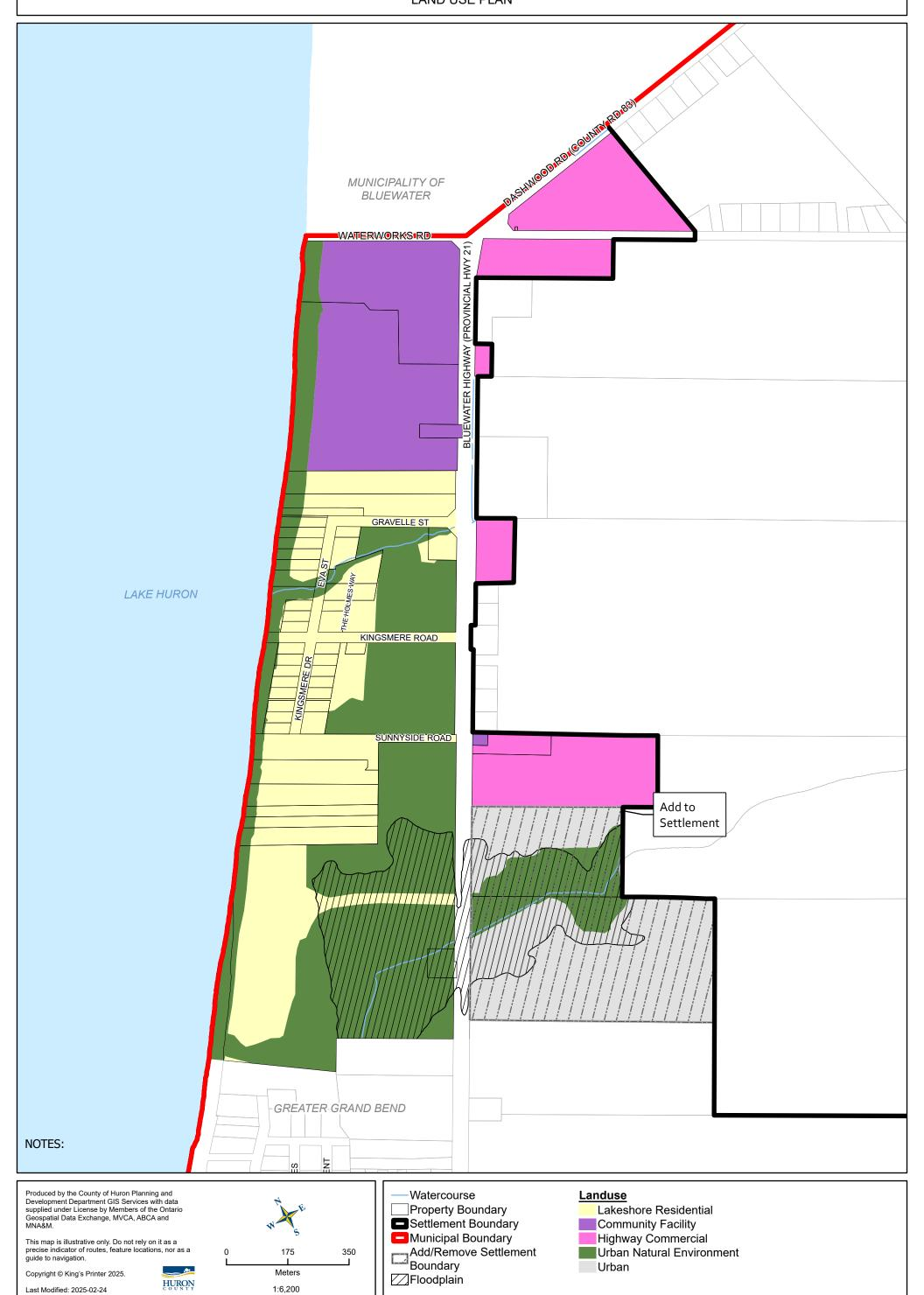


aule III ilas peeli aillelio A11 A13

OPA 11 OPA 13 OPA 19

MUNICIPALITY OF SOUTH HURON OFFICIAL PLAN

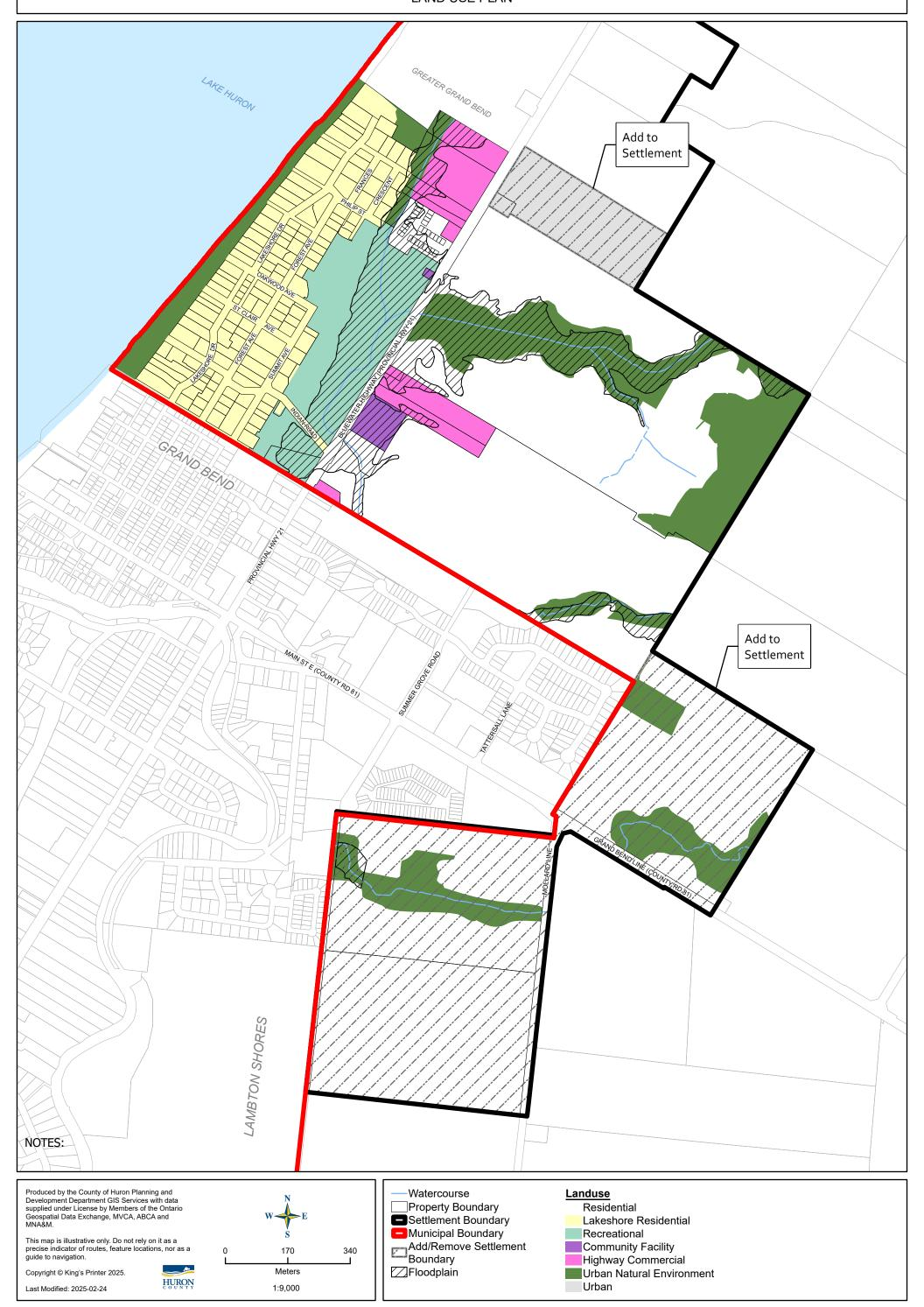
SCHEDULE "H1" GREATER GRAND BEND LAND USE PLAN



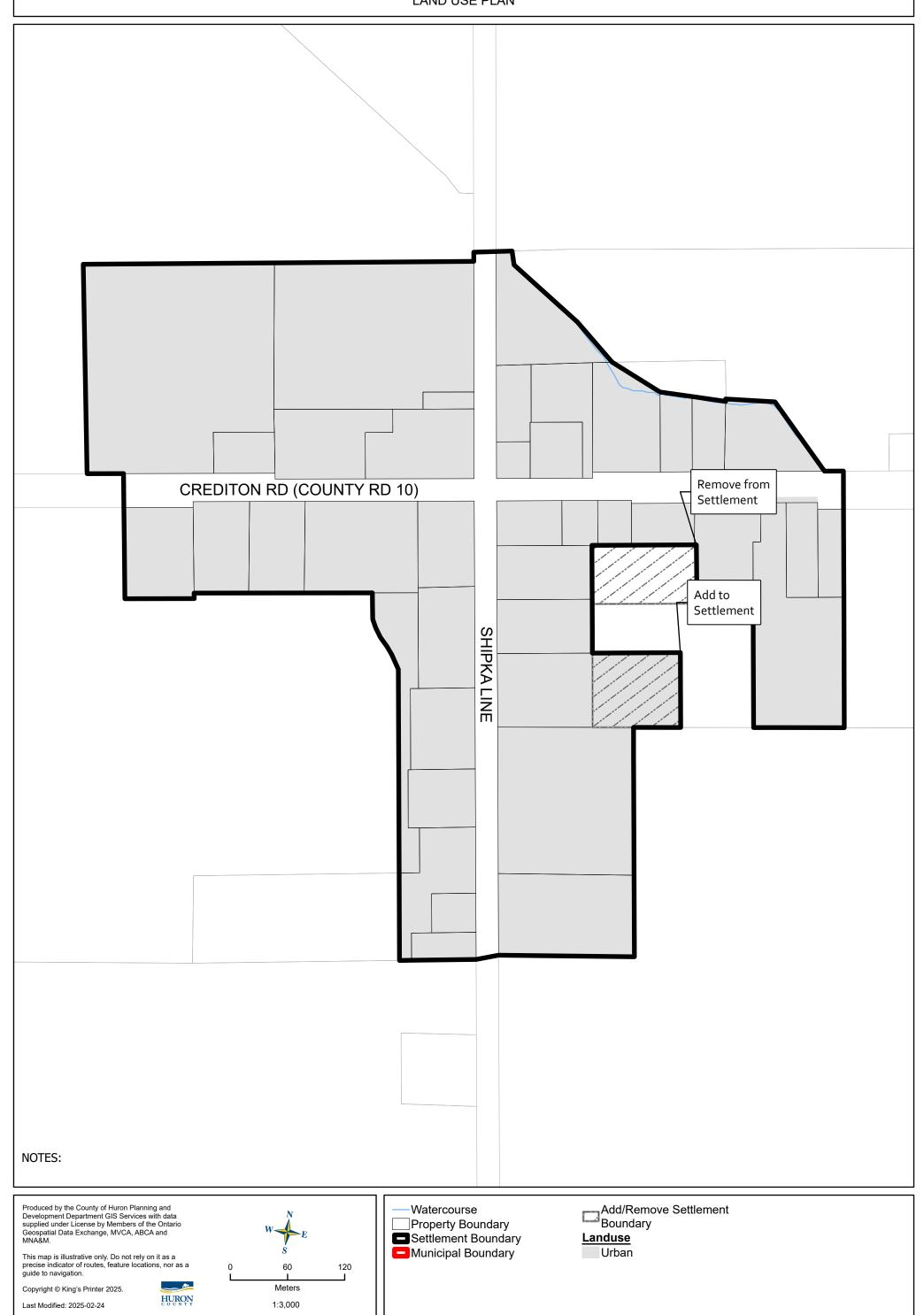
OPA 11 OPA 13 OPA 19

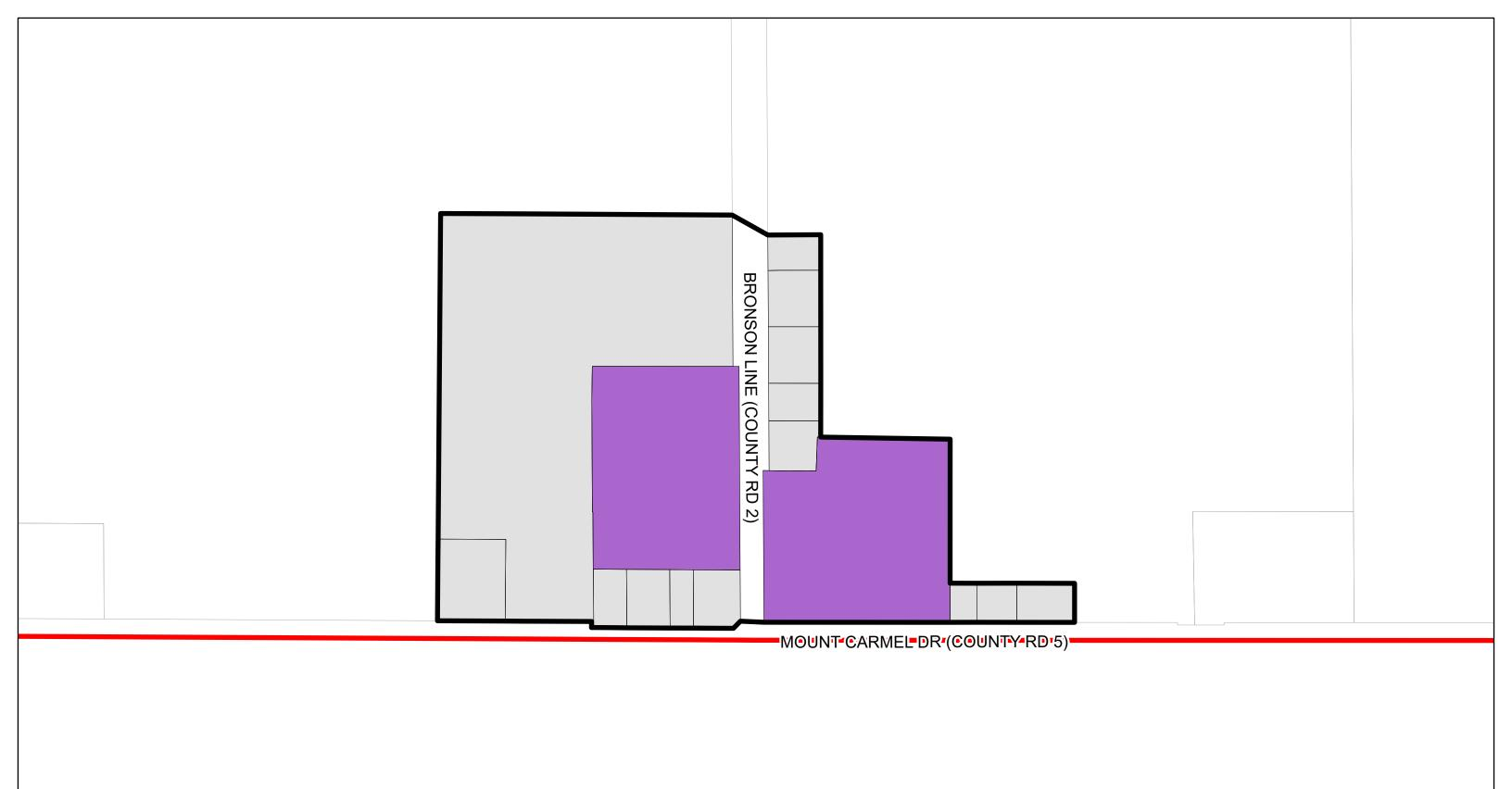
MUNICIPALITY OF SOUTH HURON OFFICIAL PLAN

SCHEDULE "H2" GREATER GRAND BEND LAND USE PLAN



SCHEDULE "I" SHIPKA LAND USE PLAN





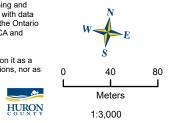
NOTES:

Produced by the County of Huron Planning and Development Department GIS Services with data supplied under License by Members of the Ontario Geospatial Data Exchange, MVCA, ABCA and MNA&M.

This map is illustrative only. Do not rely on it as a precise indicator of routes, feature locations, nor as a guide to navigation.

Copyright © King's Printer 2025.

Last Modified: 2025-02-24

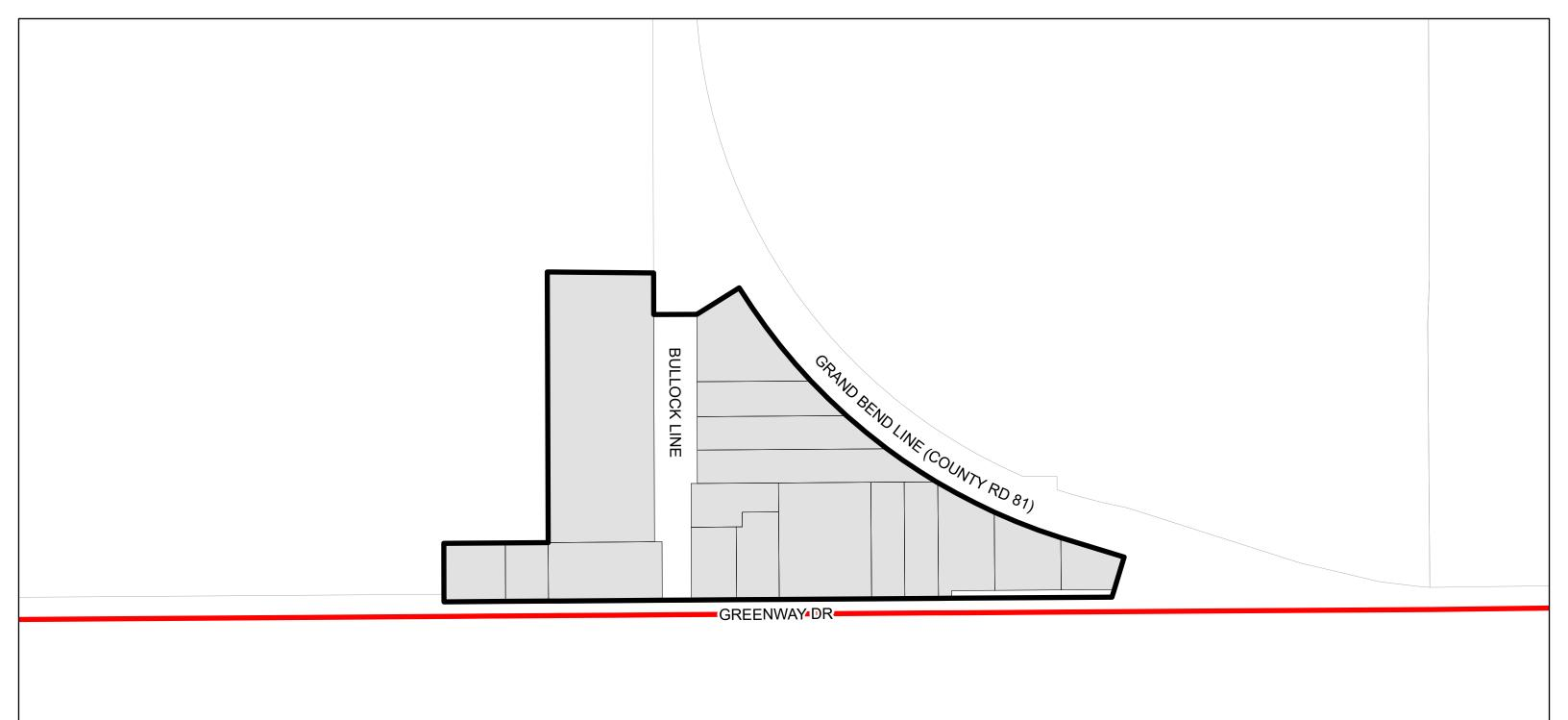


MUNICIPALITY OF SOUTH HURON OFFICIAL PLAN

SCHEDULE "J" MOUNT CARMEL LAND USE PLAN

Schedule "J" has been amended by: OPA 11





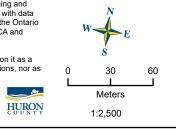
NOTES:

Produced by the County of Huron Planning and Development Department GIS Services with data supplied under License by Members of the Ontario Geospatial Data Exchange, MVCA, ABCA and MNA&M.

This map is illustrative only. Do not rely on it as a precise indicator of routes, feature locations, nor as a guide to navigation.

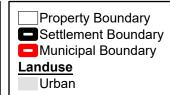
Copyright © King's Printer 2025.

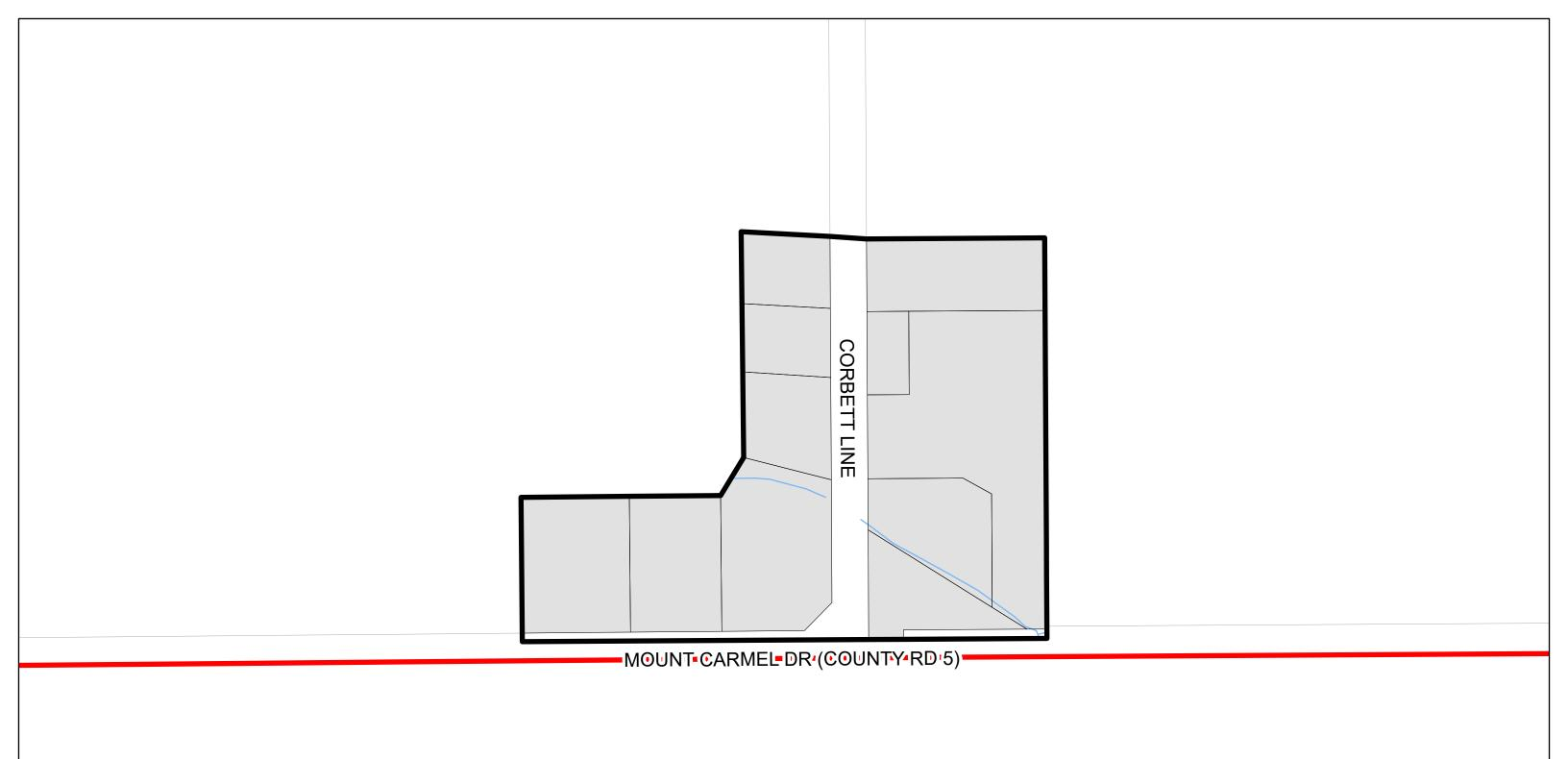
Last Modified: 2025-02-24



MUNICIPALITY OF SOUTH HURON OFFICIAL PLAN

SCHEDULE "K" GREENWAY LAND USE PLAN Schedule "K" has been amended by: OPA 11






NOTES:

Produced by the County of Huron Planning and Development Department GIS Services with data supplied under License by Members of the Ontario Geospatial Data Exchange, MVCA, ABCA and MNA&M.

This map is illustrative only. Do not rely on it as a precise indicator of routes, feature locations, nor as a guide to navigation.

Copyright © King's Printer 2025.

Last Modified: 2025-02-24



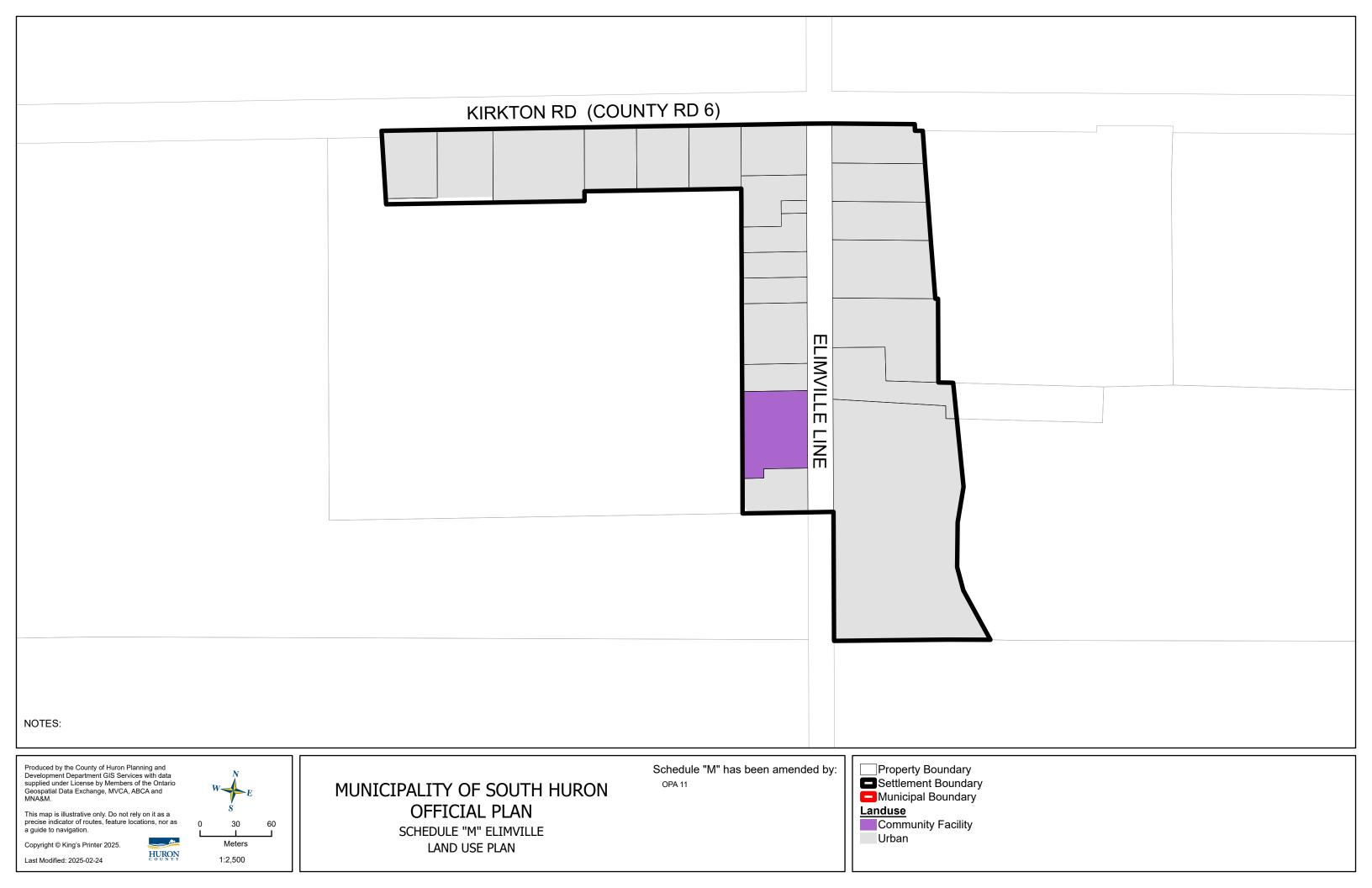
MUNICIPALITY OF SOUTH HURON OFFICIAL PLAN

SCHEDULE "L" CORBETT LAND USE PLAN

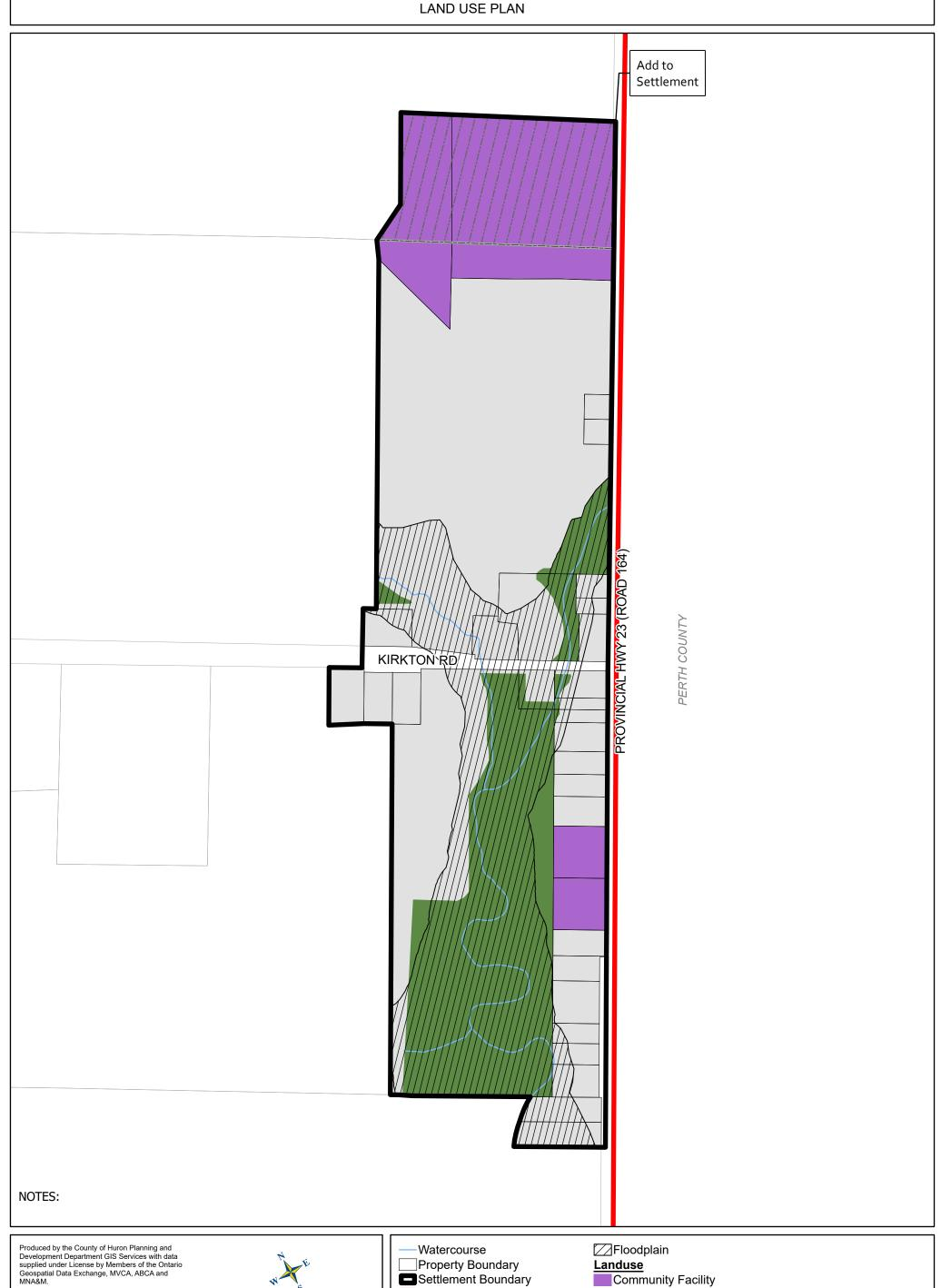
Schedule "L" has been amended by:

OPA 11

─ Watercourse─ Property Boundary─ Settlement Boundary─ Municipal Boundary► Landuse─ Urban



SCHEDULE "N" KIRKTON
I AND USE PLAN



Municipal Boundary
Add/Remove Settlement
Boundary

240

Meters

1:4,200

This map is illustrative only. Do not rely on it as a precise indicator of routes, feature locations, nor as a

HURON

guide to navigation.

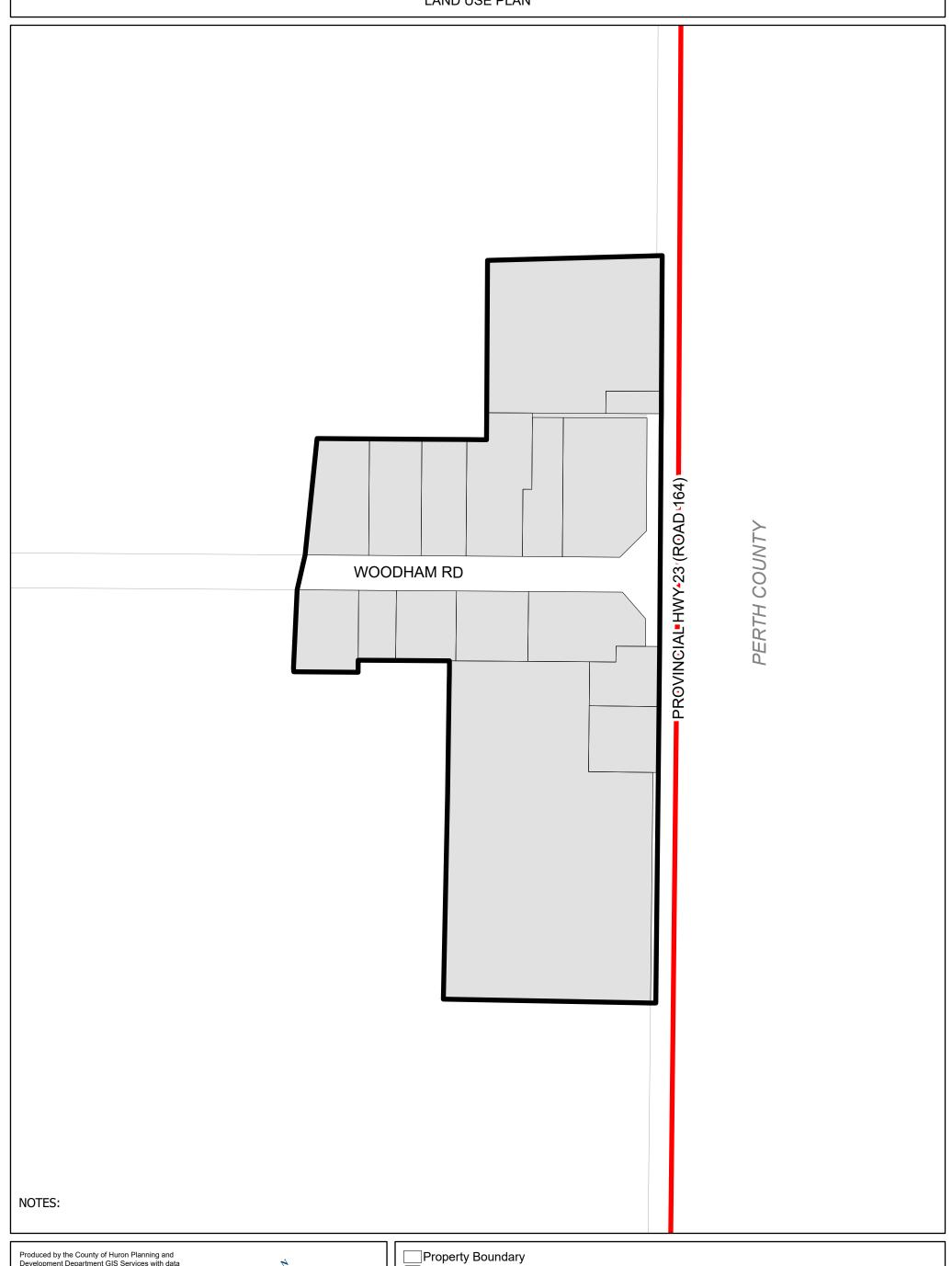
Copyright © King's Printer 2025.

Last Modified: 2025-02-24

Urban

Urban Natural Environment

SCHEDULE "O" WOODHAM LAND USE PLAN



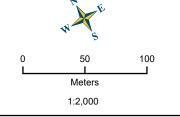
Produced by the County of Huron Planning and Development Department GIS Services with data supplied under License by Members of the Ontario Geospatial Data Exchange, MVCA, ABCA and MNA&M.

This map is illustrative only. Do not rely on it as a precise indicator of routes, feature locations, nor as a guide to navigation.

HURON

Copyright © King's Printer 2025.

Last Modified: 2025-02-24



Property Boundary
Settlement Boundary
Municipal Boundary
Add/Remove Settlement
Boundary
Landuse
Urban

